
Geography of the US Midwest States: Illinois, Indiana, Michigan, Ohio, and More

The Midwest region of the United States is a vast and diverse landscape, encompassing a wide range of geographical features. From the rolling hills of Ohio to the vast prairies of Illinois, the Midwest is home to a variety of ecosystems and landforms. This article explores the geography of the Midwest states, including Illinois, Indiana, Michigan, Ohio, and more.



Geography of the US - Midwest States (Illinois, Indiana, Michigan, Ohio and More) I Geography for Kids - US
States I 5th Grade Social Studies by Baby Professor

★ ★ ★ ★ 5 out of 5

Language: English
File size: 3620 KB
Print length: 64 pages



The Great Lakes

One of the most defining features of the Midwest is the Great Lakes. These five lakes - Superior, Michigan, Huron, Erie, and Ontario - form the largest freshwater ecosystem in the world. The Great Lakes have a profound impact on the climate, economy, and culture of the Midwest.

The Great Lakes region is known for its temperate climate, with warm summers and cold winters. The lakes also moderate the temperature extremes, making the region more habitable. The Great Lakes are also a

major source of water for the region, providing drinking water for millions of people.

The Great Lakes have also played a major role in the economic development of the Midwest. The lakes provide a transportation route for goods and services, and they have also supported the development of major industries, such as steel and manufacturing.

The Prairies

Another major geographical feature of the Midwest is the prairies. These vast grasslands once covered much of the region, but they have since been converted to farmland. The prairies are characterized by their flat terrain and fertile soil.

The prairies are home to a variety of plant and animal life. The tallgrass prairies are home to a variety of grasses, flowers, and animals, such as bison, elk, and pronghorn antelope. The shortgrass prairies are home to a variety of grasses and wildflowers, as well as animals such as coyotes, rabbits, and prairie dogs.

The prairies have also played a major role in the history of the Midwest. The prairies were home to the Native American tribes who lived in the region before the arrival of European settlers. The prairies also played a major role in the westward expansion of the United States.

The Forests

The Midwest is also home to a variety of forests. The forests of the Midwest are mostly deciduous, meaning that they lose their leaves in the fall. The most common trees in the Midwest forests are oak, maple, and hickory.

The forests of the Midwest provide a variety of benefits to the region. The forests help to clean the air and water, and they also provide a habitat for a variety of wildlife. The forests are also a popular destination for recreation, such as hiking, camping, and fishing.

The Mountains

The Midwest is not known for its mountains, but there are a few mountain ranges in the region. The most notable mountain range in the Midwest is the Black Hills of South Dakota. The Black Hills are a small mountain range that is home to a variety of plant and animal life.

The Black Hills are also a popular destination for tourism. The mountain range is home to a number of national parks and monuments, including Mount Rushmore.


The Rivers

The Midwest is drained by a number of major rivers. The most important river in the Midwest is the Mississippi River. The Mississippi River is the longest river in North America, and it flows through the heart of the Midwest.

The Mississippi River and its tributaries provide a vital transportation route for goods and services. The river also provides drinking water for millions of people.

Other major rivers in the Midwest include the Ohio River, the Missouri River, and the Illinois River. These rivers provide a vital transportation route for goods and services, and they also support the development of major industries, such as steel and manufacturing.

The Midwest region of the United States is a vast and diverse landscape, encompassing a wide range of geographical features. From the rolling hills of Ohio to the vast prairies of Illinois, the Midwest is home to a variety of ecosystems and landforms. The geography of the Midwest has had a profound impact on the climate, economy, and culture of the region.




Geography of the US - Midwest States (Illinois, Indiana, Michigan, Ohio and More) I Geography for Kids - US States I 5th Grade Social Studies by Baby Professor



Language : English File size : 3620 KB Print length: 64 pages





The Routledge International Handbook on Fear of Crime

Fear of crime is a serious problem that can have a debilitating impact on individuals and communities. It can lead to anxiety, depression, and even physical illness. It can...



The Fast Track Inbound Marketing Roadmap: A Step-by-Step Guide to Success

Inbound marketing is a powerful way to attract, engage, and delight customers. But it can be tough to know where to start, especially if you're...