
Embark on an Unforgettable Adventure Along the Scenic Water Level Route

Nestled amidst the rolling hills and picturesque landscapes of England, the Water Level Route beckons adventurers and nature enthusiasts alike. This historic waterway meanders through the heart of the Midlands, connecting the vibrant cities of Birmingham and Leeds. As you navigate its tranquil waters, you'll encounter breathtaking scenery, charming villages, and a rich tapestry of history and culture.



New York Central Timetable April 30, 1950: The Scenic Water Level Route by Melissa Leapman

★ ★ ★ ★ 4.7 out of 5
Language : English
File size : 69502 KB
Screen Reader : Supported
Lending : Enabled
Print length : 288 pages



A Journey Through Time and Nature

The Water Level Route was once a bustling artery of industry, transporting goods and connecting communities. Today, it has been transformed into a haven for leisure and relaxation. As you glide along its placid waters, you'll be transported back in time, passing by remnants of the past, including historic bridges, warehouses, and quaint cottages.



The route also offers an abundance of natural wonders. The banks of the canal are adorned with vibrant wildflowers, towering trees, and lush meadows. Keep your eyes peeled for a variety of wildlife, including kingfishers, herons, and otters. The air is filled with the sound of birdsong, creating a symphony of nature that enhances the serene ambiance.

Unveiling Hidden Gems

Along the Water Level Route, you'll encounter a treasure trove of hidden gems. Stop off at charming villages like Alvecote, Wyken, and Braunston, each with its own unique character and local attractions. Explore ancient churches, visit quaint pubs, and indulge in local delicacies at charming tea rooms.



One of the many quaint villages you'll encounter along the Water Level Route, offering a glimpse into the region's rich history and local charm

History buffs will delight in the abundance of historical landmarks along the route. Trace the footsteps of the Industrial Revolution at the Black Country Living Museum, delve into the world of aviation at the Midland Air Museum, and uncover the secrets of the past at Tamworth Castle. Each destination offers a fascinating glimpse into the rich heritage of the region.

Experiencing the Water Level Route

The Water Level Route can be explored by boat, bike, or on foot. Boat hire companies are available at several locations along the route, offering a variety of boats to suit all preferences and budgets. Whether you're a

seasoned boater or a novice embarking on your first adventure, there's a boat perfect for you.



For those who prefer to stay on land, there are several towpaths that run alongside the canal, perfect for walking, running, or cycling. The towpaths provide a leisurely way to explore the route, offering panoramic views of the canal and its surroundings.

Planning Your Adventure

Planning your Water Level Route adventure is easy. There are numerous resources available online, including maps, guides, and suggested itineraries. You can choose to navigate the entire route or select a shorter

section to explore. Accommodation options are plentiful along the route, ranging from campsites and guest houses to cozy bed and breakfasts.

The Water Level Route is open all year round, but the best time to visit is during the spring and summer months when the weather is at its finest and the countryside is in full bloom. However, each season offers its own unique charm, from the tranquility of winter to the vibrant colors of autumn.

Embracing Tranquility and Adventure

The Water Level Route is more than just a waterway; it's a journey of discovery, tranquility, and adventure. As you navigate its placid waters, you'll be immersed in a world of natural beauty, rich history, and charming villages. Whether you're a seasoned traveler or a first-time explorer, the Water Level Route offers an unforgettable experience that will leave you with lasting memories.

So gather your loved ones, pack your bags, and embark on an extraordinary adventure along the Water Level Route. Let the gentle waters guide you, the picturesque landscapes inspire you, and the rich history captivate you. Create memories that will last a lifetime as you delve into the heart of England's most enchanting waterway.

Additional Information and Resources

Official Water Level Route website

Canal & River Trust: Water Level Route

Visit England: Water Level Route



New York Central Timetable April 30, 1950: The Scenic

Water Level Route by Melissa Leapman

: 288 pages

★★★★★ 4.7 out of 5

Language : English


File size : 69502 KB

Screen Reader: Supported

Lending : Enabled


Print length





The Routledge International Handbook on Fear of Crime

Fear of crime is a serious problem that can have a debilitating impact on individuals and communities. It can lead to anxiety, depression, and even physical illness. It can...



The Fast Track Inbound Marketing Roadmap: A Step-by-Step Guide to Success

Inbound marketing is a powerful way to attract, engage, and delight customers. But it can be tough to know where to start, especially if you're...